

COMPRESSPORT TRAIL MENORCA DE CAVALLS

19-20-21 mayo 2017

www.trailmenorca.com 😭 💟 🧿



1.- PLAÇA PINS SQUARE TO PONT D'EN GIL (is not an aid station): Lat 40.008264, Long 3.796413

From Plaça Pins square take Capitan Negrete Avenue // Carry on along this avenue without taking any turning off // At the end of the avenue turn left to Francesc de Borja Moll Avenue // At the roundabout take the 1st exit. Carry on along Camí de Son Salomó // At the roundabout take the 3rd exit following the signs for Ronda Nord / RC-1 // At the next roundabout take the 1st exit: C/Tres Alqueries (you will see a petrol station and Eroski supermarket) // Continue along this road and at the next roundabout take the 1st exit: Ronda de sa punta – Urb Calas Piques, you will pass a roundabout but carry on along this street // Park at the end of the street, now you need to walk to Pont d'en Gil

2.- PONT D'EN GIL TO SON MORELL: Lat: 40.046138, Long: 3.868521

Take Ronda de Sa punta – Urb Calas Piques street (you will pass a roundabout) // At the second roundabout take the 2nd exit: Torre del Ram road (leave Calan Blanes) // At the next roundabout take the 3rd exit: Ronda Nord /RC-1 // At the next four roundabouts carry straight on // At the fifth roundabout take the 2nd exit following the signs to Cala Morell, continue along this road // After about 1,3 kms there is a fork in the road, take the left hand fork: Camí de Son Morell // Continue along this road and you will find the aid station.

3. SON MORELL TO EL PILAR: Lat: 40.035888, Long: 3.972833

Take the way back until you reach a roundabout, take the 2nd exit: Ronca RC1-Maó // At the next roundabout take the 3rd exit: Ferreries – Maó Me1 and continue along the main road // Before going down a slope you will see a karting area on your left, continue and take the right hand turning towards "Camí del Pilar" // Follow this road, pass under a bridge (across the main road below) and arriving at a STOP continue along the left // Continue along this road until you reach the parking of El Pilar // Now you have to continue walking towards the beach, you will see the aid station (1,5 kms from the parking).

WE RECOMMEND NOT TO GO TO THIS AID STATION

4.- EL PILAR TO BINIMEL·LA: Lat 40.046188, Long 4.055170



















COMPRESSPORT TRAIL MENORCA DE CAVALLS

19-20-21 mayo 2017

www.trailmenorca.com 😭 💟 🧿



Take the way back until you see the main road // Follow the right road and then join the main road // Follow the signs to Maó-Mahon // Carry on along this main road. // At the next roundabout take the 4th exit to Maó Me1 (you will pass through a tunnel) // Continue along this main road until you arrive at Es Mercadal town // At the end of the town you will see a roundabout with a yellow tractor in the middle, at that roundabout take the 2nd exit to Via Ronda // You will pass a roundabout and at the second roundabout take the 2nd exit to Camí de Tramontana // Turn right and continue along this road // When you reach the fork turn to the sign Fornells // After 450 mts turn left following the signs to Playa Binimel·la // Continue along this road and you will find the aid station

5.- BINIMEL·LA TO PLAYAS DE FORNELLS: Lat 40.043110, Long 4.111143

Back to the dirt road and then turn left Fornells – Mercadal – Cap de Cavalleria // Continue along that road: Camí de Tramontana // At the roundabout take the 3rd exit to Fornells // After 1,5 kms (aprox) turn left to Platges de Fornells // At the next roundabout carry straight on by taking the 2nd exit // Turn 1st left to a parking, you will find the aid station

6.- PLAYAS DE FORNELLS TO ARENAL D'EN CASTELL: Lat 40.023612, Long 4.187372

Take the opposite way to leave Playas de Fornells following the signs to Es Mercadal- Mao // At the roundabout take the 3rd exit to Arenal d'En Castell // Continue following always sings to Arenal d'En Castell // When you arrive at Arenal d'en Castell, continue until the end of the street and then turn right (you will see Hotel Aguamarina on your left) // The aid station is about 150 mts on your left hand side

7.- ARENAL D'EN CASTELL TO FAVARITX: Lat 39.995321, Long 4.242672

Cotinue for this road and take the 1st turn on your right // You will see an STOP and you need to turn left (going to Dpons and Lacoste shops) // Follow the street until you arrive to a roundabout // Take the road Me-9 to Maó-Addaia // At the second roundabout take the 3rd exit to Maó Me-7 // At the next roundabout take the branch to Favaritx // Continue along this road and you will see the aid station.















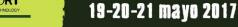






COMPRESSPORT TRAIL MENOR DE CAVAL

www.trailmenorca.com 🚮 💌 🧟



8.- FAVARITX TO ES GRAU: Lat 39.949154, Long 4.267545

Return by the same road // At the roundabout take the road to Mao Me-7 // After driving several kilometres (about 6,6 kms) turn left to Es Grau // Continue along this road until the beach parking.

9.- ES GRAU TO ES CASTELL: Lat 39.876829, Long 4.289268

Take the opposite way to leave Es Grau // You will reach a junction with Me-7 road, turn left towards Mahon // At the roundabout carry straight on following the signs to "Port – Es Castell" // Drive around all the harbour // Continue up the hill to "centre ciutat", you will see on the left Jagaro Restaurat // At the roundabout take the 2nd exit to Es Castell // At the next roundabout take the 3rd exit to Es Castell // At the next two roundabouts carry straight on and at the 3rd roundabout take the 1st exit to "Aparcament (parking) and Sant Lluis" and immediately turn right to the parking. The aid station is on the football field

10.- ES CASTELL TO BINIBECA (or Binibequer): Lat 39.823800, Long 4.230531

Exit the parking and turn right direction Sant Lluis // Turn right before arriving to the cemetery // Continue along this road until you arrive to Sant Lluis, you will see in front of you a petrol station BP// Turn right and at the next roundabout take the 3rd exit to Alcalfar. // Pass the petrol station and at the roundabout take the 2nd exit following always the signs to Binibequer // Follow the road until you reach the turnoff to the left towards Binibequer (at 1.5 kms) // At the roundabout take the 1st exit to Mar Mediterranea street // Take the 3rd street on your left "C/Des Timo" // Park at the end of the street

11.- BINIBECA TO CALA'N PORTER: Lat 39.874023, Long 4.135148

Go back to C/Des Timo, at the end of the street turn left and then turn again to the left into C/des Palangre // At the roundabout take the 1st exit to Binisafuller (C/ Llevant) // Continue along this road following the signs to Binidalí – Binisafuller (you will pass a beach) // Take the 3rd street on your right following the signs to Sant Climent // Continue along this road following always the signs to Sant Climent // When you arrive to Sant Climent, turn left signposted Cala'n Porter // At the next three roundabouts carry straight on always following the signpost for Cala'n Porter // When you arrive to Cala'n

















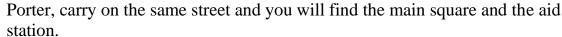




COMPRESSPORT TRAIL MENORGA DE CAVAL

19-20-21 mayo 2017

www.trailmenorca.com 😭 💟 🧿



12. CALAN PORTER TO SANTO TOMAS: Lat 39.915715, Long 4.039792

Leave Cala'n Porter // Follow always the signs to Sant Climent. // Pass the village of Sant Climent // At the next roundabout take the 3rd exit to Ciutadella // At the next roundabout carry straight on // At the next roundabout take the 2nd exit to Alaior – Ciutadella (be careful with the cars coming on your right) // Now you are on the main road Mao – Ciutadella // Pass the village of Alaior and after some kilometres turn left to Es Migjorn – Sant Tomas Me16 // Follow always the signposts to Santo Tomas // When you arrive to Santo Tomas you will see a roundabout with a nest on the middle, turn left (unique exit) // Continue along this road until you find the public parking on your right handside (just after H. Santo Tomas and before H. Lord Nelson)

13.- SANTO TOMAS TO CALA GALDANA: Lat 39.940064, Long 3.960080

Take the opposite way to leave Santo Tomas and arrive to Es Migjorn // At the roundabout take the 3rd exit following the signs to Ferreries // Continue along this street and road // You will pass the village of Es Migjorn and after some kms you will see the village of Ferreries at your right handside. // You will arrive to a STOP, turn left to Cala Galdana // At the roundabout take the 5th exit to Cala Galdana // Follow the signs to the beach and pass a bridge.// At the roundabout turn right and park the car in the parking // Walk down to the beach and you will see the aid station.

14.- CALA GALDANA TO SON SAURA

Take the opposite way to leave Cala Galdana // At the roundabout take the 4th exit following the sings to Ciutadella Me1 // Continue along the main road and at the next roundabout take the 3rd exit to Ronda RC2 – Cala en Bosc // At the next 2 roundabouts carry straight on // At the third roundabout take the 3rd exit following the signs to Arenal de Son Saura // Continue along this road until you arrive at Son Saura parking.

15.- SON SAURA TO CAP D'ARTRUTX: Lat 39.923803, Long 3.824260



















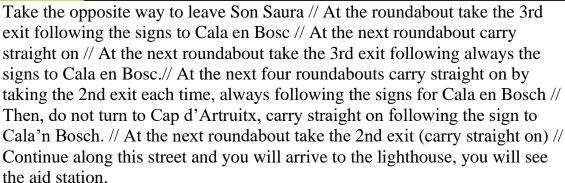




COMPRESSPORT TRAIL MENORCA DE CAVALIS

19-20-21 mayo 2017

www.trailmenorca.com 🚮 💟 🧿



16.- CAP D'ARTRUTX TO FINISH LINE (M° ANGELS CARDONA SECONDARY SCHOOL) Lat 39.992540, Long 3.837630

Take the opposite way direction Ciutadella.// At the next six roundabouts carry straight on following the signs to Ciutadella // At the seventh little roundabout take the 4th exit and turn right to the parking

















